TROOPERS HILL NATURE RESERVE OUTLINE DESIGN PROPOSALS - ENTRANCE F

DESIGN RATIONALE:

BRISTOL CITY COUNCIL

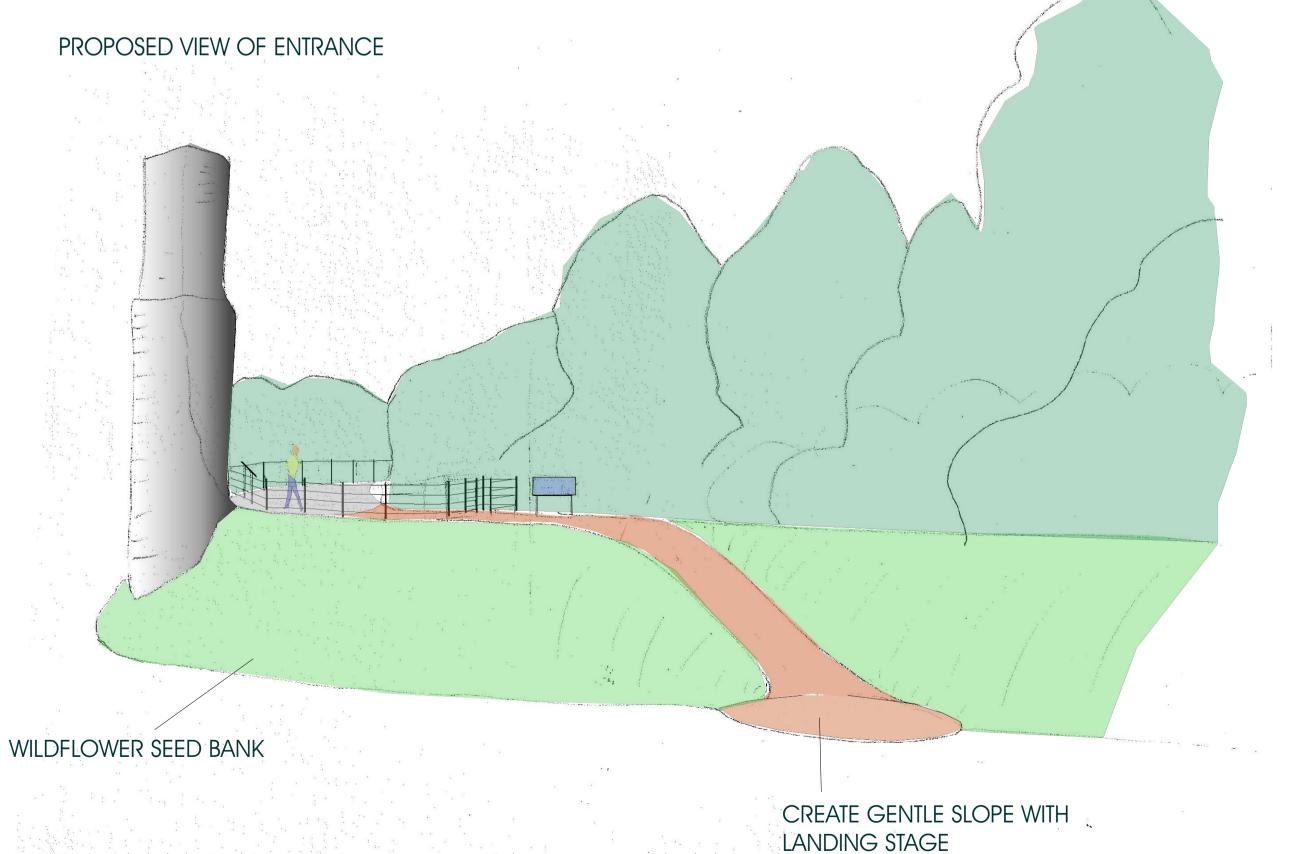
Planning, Transport & Sustainable Development

Landscape Design Team

15/11/07


-ENHANCE SETTING OF CHIMNEY, A GRADE 11 LISTED ARCHITECTURAL FEATURE. -REDUCE VISUAL CLUTTER - MOVE ENTRANCE AWAY FROM CHIMNEY -PREVENT ACCESS UP BANK TO IMPROVE SAFETY AND REDUCE EROSION -IMPROVE VISUAL APPEARANCE OF ENTRANCE TO ATTRACT PEOPLE IN.



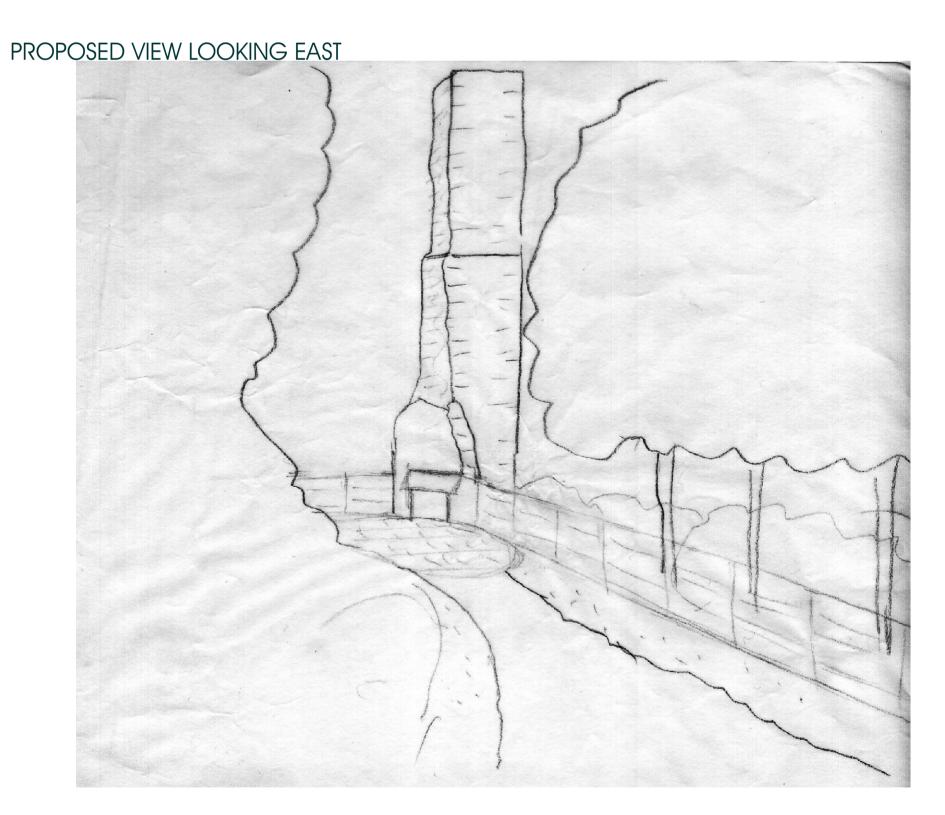


REMOVE EXISTING TIMBER FENCE

EXISTING VIEW LOOKING EAST



CREATE PAVED SEMICIRCULAR AREA ADJACENT TO CHIMNEY: -ENHANCES SETTING -POTENTIAL LOCATION FOR INTERPRETATION BOARD -EASE OF MAINTENANCE - CAN ERECT SCAFFOLDS ETC





EXAMPLE ESTATE FENCING & KISSING GATE NEAT & VISUALLY RECESSIVE


SURFACING MATERIALS



COLOURED MACADAM PAVING TO COMPLEMENT EXISTING SOIL COLOUR & LANDSCAPE CHARACTER

PAVING ADJACENT TO CHIMNEY

PENNANT SANDSTONE TO COMPLIMENT CHIMNEY AND ITS BLACK BUILDING BLOCKS. REINFORCE CONNECTION TO QUARRYING HISTORY OF TROOPERS HILL.



OPPORTUNITY TO COMBINE DESIGN WITH REMEDIAL WORKS TO CHIMNEY POTENTIAL TO EXPLORE AND EXCAVATE ARCHAEOLOGICAL REMAINS, SUCH AS THE WALL



